



CTD Data RV Heincke HE441

Data Processing Report

Contents

1	Introduction	1
2	Workflow	1
3	Cruise details	3
4	Sensor Layout	3
5	Processing	3
6	Results	5

Contact: Gerd Rohardt Alfred-Wegener-Institute Am Handelshafen 12, D-27570 Bremerhaven, GERMANY Mail: info@awi.de

Processing Agency: FIELAX Schleusenstr. 14, D-27568 Bremerhaven, GERMANY Mail: info@fielax.de Ref.: CTD-HE441-report.pdf

Vers.: 1	Date: 2016/04/07	Status: final	



1 Introduction

This report describes the processing of CTD raw data acquired by Seabird SBE 911plus CTD on board RV Heincke during expedition HE441.

2 Workflow

The different steps of processing and validation are visualized in Figure 1. The CTD raw data are delivered from Gerd Rohardt (AWI). The station book of the RV Heincke cruise is extracted from the DAVIS SHIP data base (https://dship.awi.de). The first CTD station and cast is processed manually in SBE Data Processing to configure the *.psa Seabird routines Data Conversion, Wild Edit, Bottle Summary, Split, Translate, Cell Thermal Mass, Loop Edit and Bin Average. The Seabird routines are then run in a batch job CTDjob in ManageCTD to process the complete CTD data set. The downcast of each CTD station/cast is used for further processing. In CTDjob the start record and the lowest altimeter point of the downcast is selected. With the Utilities \rightarrow Dship Ebook function of ManageCTD the DAVIS SHIP station book extraction is used for getting the header information of all CTD stations/casts of the cruise. ManageCTD Utilities -> Find Profile function compares station times of the header with the entries in the station book to find out the correct naming of the stations and casts. In CTDheader in ManageCTD the header information of each CTD station/cast is displayed, controlled and corrected if necessary. CTDdespike in ManageCTD is used for a visual check of the data and to erase/interpolate spikes in the data if necessary. Additionally, a sensor pair (Temp1/Sal1 or Temp2/Sal2) is chosen for each station/cast of the RV Heincke cruise in CTDdespike.

ManageCTD *Utilities* \rightarrow *CheckDoubleSensors* controls the quality of temperature and conductivity sensors. For this purpose outliers of too high sensor pair differences could be removed. The data is then converted to spreadsheet format with *dsp2odv* for visualization of the data in Ocean Data View (ODV). The second visual inspection of the CTD data allows a comparison with data from other CTD casts from close-by stations to verify the oxygen sensor data. Therefore, potential reference cruise data is downloaded from PANGAEA (http://www.PANGAEA.de). The reference data is converted to *.mat format. In the ManageCTD Final Processing the CTD data is displayed together with the reference data. Bad data points, sensors or casts are interpolated or erased from the data set and filters are applied if necessary. The processed CTD data are written to text files and imported to PANGAEA (http://www.PANGAEA.de) for publication.

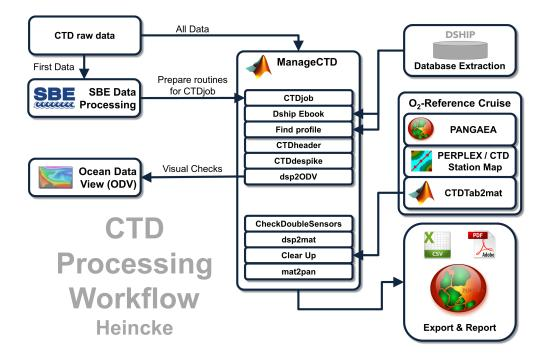


Figure 1: CTD data Processing Workflow



3 Cruise details

Vessel name	RV Heincke
Cruise name	HE441
Cruise start	20.03.2015 Bremerhaven
Cruise end	31.03.2015 Bremerhaven
Cruise duration	12 days
No. of CTD casts	9

4 Sensor Layout

This chapter describes the CTD sensors mounted during this cruise: SBE 911plus CTD (SN: 1015), SBE Instrument Configuration Version 7.23.0.1.

ID	Sensor Name	Serial No.	Calibration Date
55	TemperatureSensor	5354	21-Jan-12
3	ConductivitySensor	2470	15-Nov-13
45	PressureSensor	1015	05-Oct-10
55	TemperatureSensor	5375	21-Jan-12
3	ConductivitySensor	3810	08-Feb-12
0	AltimeterSensor	46466	23-Mar-09
71	WET_LabsCStar	1348DR	13-Oct-2010
20	FluoroWetlabECO_AFL_FL_Sensor	1346	26-Feb-2009
38	OxygenSensor	1597	19-Jun-12

5 Processing

Details of processing procedures and processing parameters are described in *CTD Processing Logbook of RV Heincke* (hdl:10013/epic.47427).

Density Inversions and Manual Validation

Obvius outliers were removed manually. For the visual check density inversions > 0.005 kg/m^3 and > 0.01 kg/m^3 were flagged differently for display but removed automatically. Decisions whether the flagged values were manually removed or not are based on the description in *CTD Processing Logbook of RV Heincke* (hdl:10013/epic.47427).

Sensor Differences

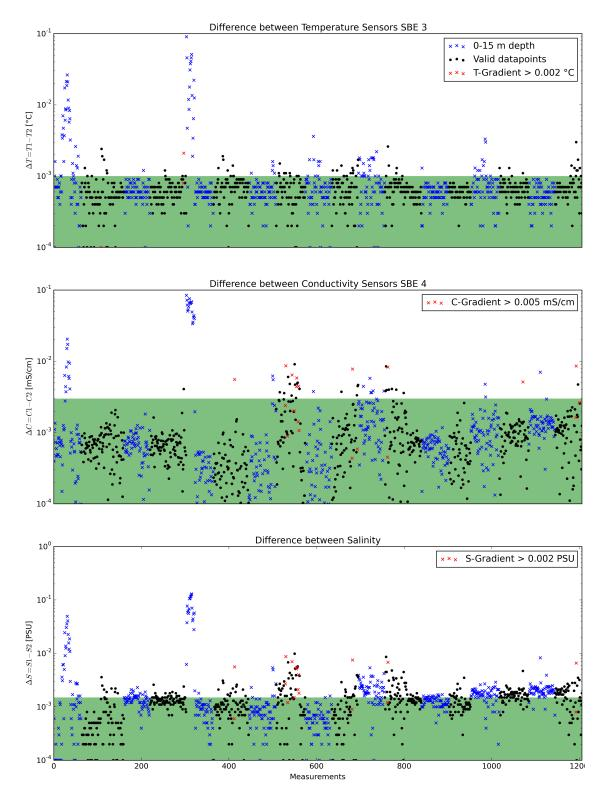


Figure 2: Data accuracy of sensor pairs HE441



6 Results

A complete processing overview for each sensor at each station is summarized in the table in the Appendix (Figure 3).

Double Sensor Check

In Figure 2, the absolute residuals between the two sensorpairs are shown for the measured parameters *Temperature* and *Conductivity* and the derived parameter *Salinity*. Measurements in shallow water depths < 15 m (blue crosses) and gradients between two datapoints exceeding a defined threshold (red crosses) were omitted for accuracy calculation.

	Accuracy	Measurements re-	Remaining measure-
		moved	ments
Parameter	given by manufacturer	Surface 0-15m + gradi-	within accuracy specifi-
		ent filter	cations
Temperature	$\pm 0.001^{\circ}C$	46.10%	91.85%
Conductivity	$\pm 0.003 mS/cm$	47.60%	96.20%
Salinity	$\pm 0.0015 PSU$	47.35%	65.51%

Comments

- 9 CTD/RO "on ground" entries in DShip station book
- 9 CTD raw data sets delivered
- 1 CTD cast data set with unequal sensor pair values and oxygen data differs from reference cast (data deleted)
- 8 CTD casts processed and uploaded
- of these 8 processed CTD casts:
 - 22 data points interpolated
 - 0 data points erased



Result files

Text File (HE441_phys_oce.tab):

Column separator	Tabulator "\t"
Column 1	Event label
Column 2	Date/Time of event
Column 3	Latitude of event
Column 4	Longitude of event
Column 5	Elevation of event
Column 6	DEPTH, water
Column 7	Pressure, water
Column 8	Temperature, water
Column 9	Conductivity
Column 10	Salinity
Column 11	Temperature, water, potential
Column 12	Density, sigma-theta (0)
Column 13	Oxygen
Column 14	Oxygen, saturation
Column 15	Attenuation, optical beam transmission
Column 16	Fluorometer
Column 17	Number of observations

The format is a plain text (tab-delimited values) file.

Processing Report (CTD-HE441-report.pdf):

This PDF document.

				en								
Commente		no btl file	no btl file	no btl file; sensor pairs unequal; oxyger	reference cast different; cast deleted	no btl file	no btl file	no btl file	no btl file	no btl file	no btl file	
ce	Offset	~ 1.5	~ 1.6			~ 1.5	~ 1.5	~ 1.5	~ 2.1	~ 1.5	~ 1.5	
Oxygen reference	dist. (km)	9.18	9.4		9.3	9.41	9.44	8.8	9.43	16.34	15.46	
Oxy	interp erased cruise/sss-cc dist. (km) Offset	HE370/34-1 9.18	HE370/34-1 9.4		E370/34-1	HE370/34-1 9.41	HE370/34-1 9.44	HE370/34-1 8.8	HE404/29-1 9.43	HE370/08-1 16.34	HE370/08-1 15.46	
ete	rased	H 0	0		<u> </u>	0	0	0	0	0	0	0
complete	nterp e	0	5			5	0	5	Ţ	5	1	22
γ												0
Oxy	interp erased		1			1		1		1		4
Fluor	erased											0
FI	interp		1			1		1		1		4
Trans	erased		_			_						4 0
ī	l interp		-			1		1		1		0
Sal	interp erased interp erased interp erased interp erased		1			1		1	1	1	1	9
	int int	_										0
Temp	terp era	_	1			1		1		1		4
ensor	air in	1	1		1	1	2	2	H	1	1	
Cilo namo	<u>_</u>	001-01.*	012-01.*		013-01.*	014-01.*	015-01.*	017-01.*	018-01.*	031-01.*	047-01.*	
Depth	[m]	33.0			32.2	32.6			24.7			
Position	Longitude	7° 21.48' E 33.0	7° 21.91' E 33.5		7° 21.78' E 32.2	7° 21.76' E 32.6	7° 21.74' E 31.4	7° 21.65' E 31.9	7° 26.50' E	6° 13.60' E 26.6	6° 13.36' E	
Position	atitude	13:51 54° 5.51' N	54° 5.75' N		54° 5.66' N			54°5.33' N	54° 25.78' N		53° 59.15' N	
Timo	-	13:51	14:13		15:12	16:05	17:09	7:11	21:10	20:05	7:29	ĺ
Date	המוב	20.03.2015	CTD/RO 21.03.2015 14:13 54° 5.75' N		0013-1 CTD/RO 21.03.2015 15:12 54° 5.66' N	21.03.2015 16:05 54° 5.72' N	21.03.2015 17:09 54° 5.73' N	CTD/RO 22.03.2015 7:11 54° 5.33' N	CTD/RO 23.03.2015 21:10 54° 25.78' N 7° 26.50' E 24.7	CTD/RO 25.03.2015 20:05 53° 59.68' N	CTD/RO 27.03.2015 7:29 53° 59.15' N 6° 13.36' E 26.6	
Gear	Abbr.	CTD/RO	CTD/RO		CTD/RO	CTD/RO	CTD/RO	CTD/RO	CTD/RO	CTD/RO		
Station	HE441/	0001-1	0012-1		0013-1	0014-1	0015-1	0017-1	0018-1	0031-1	0047-1	

Figure 3: CTD data Processing Summary HE441 Page 7 of 8



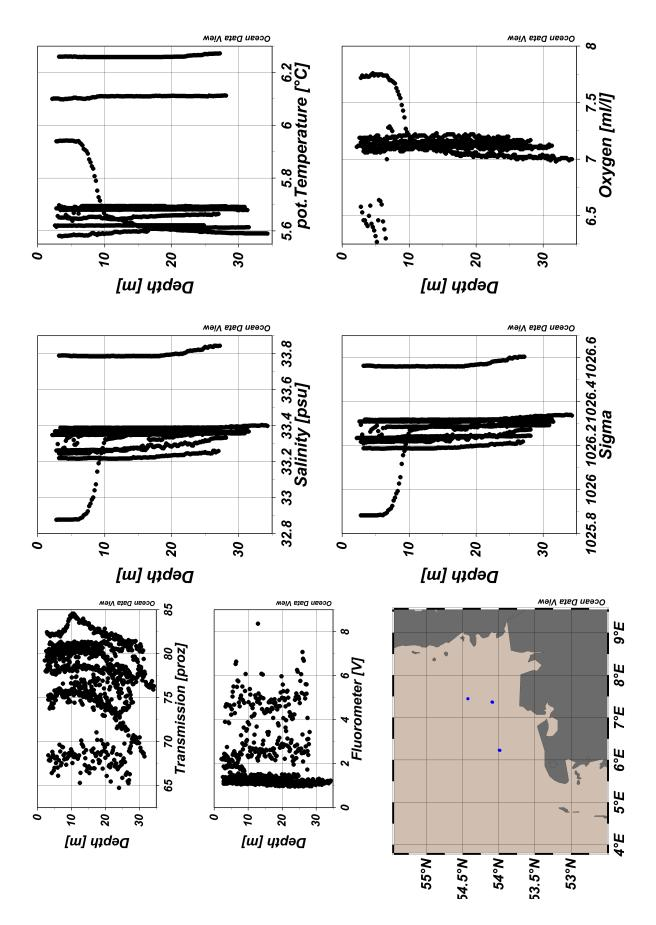


Figure 4: ODV Screenshot of HE441 CTD data Page 8 of 8