

Coastal erosion and the resulting impacts along the ice-rich permafrost coast of the

Yukon Territory



Anna M. Konopczak^{1,2}, Gavin K. Manson³, Hugues Lantuit^{1,2}

- ¹ Department of Periglacial Research, Alfred Wegener Institute Helmholtz Centre for Polar- and Marine
- Research, Potsdam, Germany
- ² Institute of Earth and Environmental Science, University of Potsdam, Germany
- ³ Geological Survey of Canada-Atlantic, Dartmouth, Canada



Background

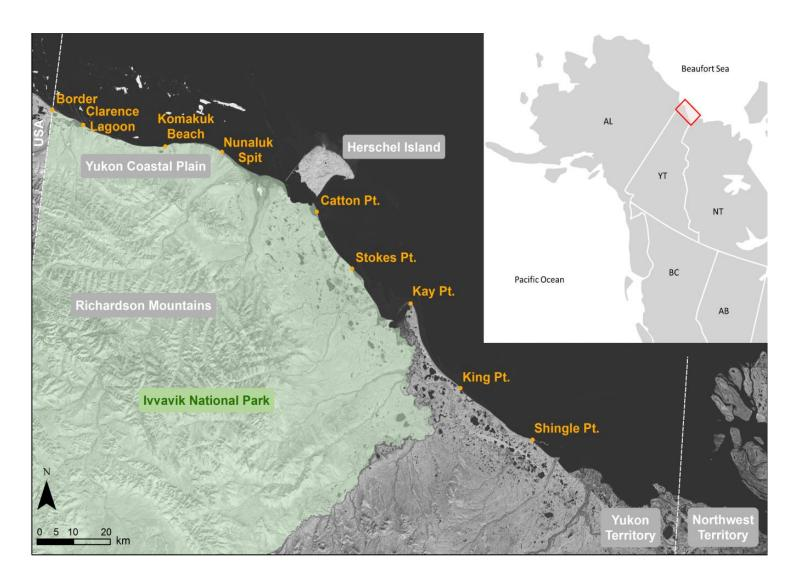


- Permafrost contains 2 x more carbon as is circulating in our atmosphere
- > 1/3 of all coasts worldwide consist of permafrost
- Arctic coasts erode up to 30 meters per year



Study Area










Study Area





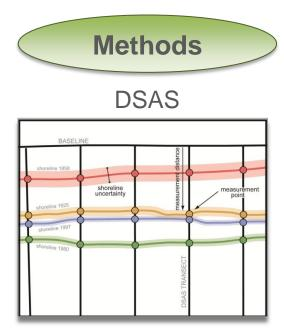
Data & Methods







- Aerial imagery
- Satellite imagery
- DEMs
- Archaeological database



Linear coastline projection






Data & Methods

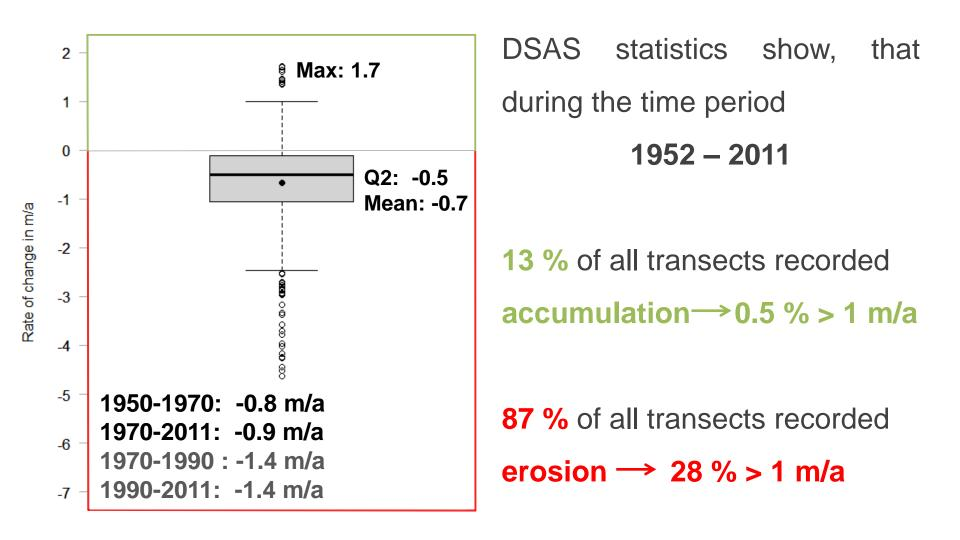


GEMEINSCHAFT



Anna Konopczak, Gavin Manson, Hugues Lantuit

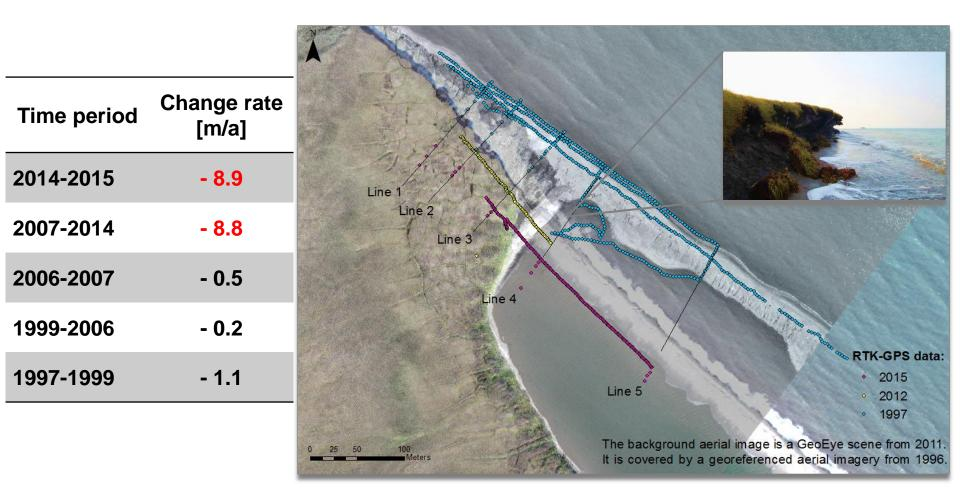
Coastal dynamics along the Yukon





Results: Stokes Point west



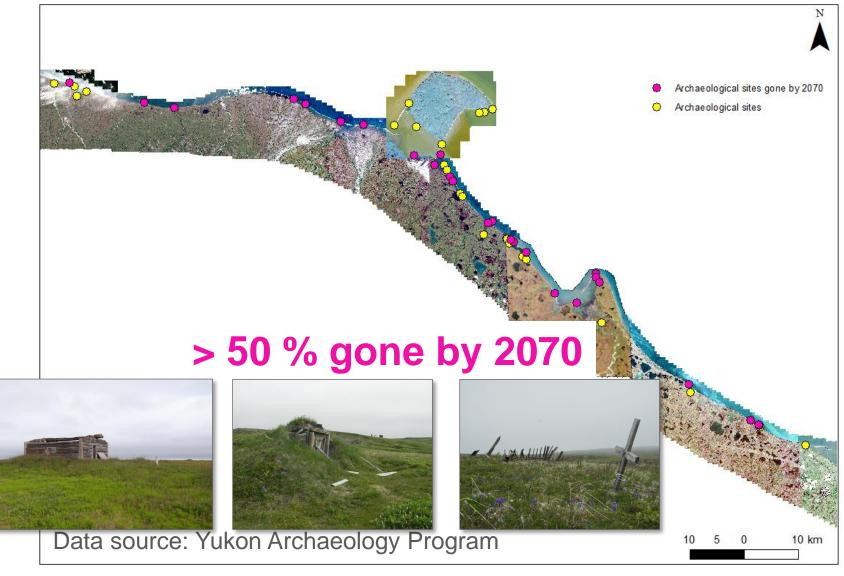




Impact on cultural sites



HELMHOLTZ



Anna Konopczak, Gavin Manson, Hugues Lantuit



Cultural losses at Nunaluk







Cultural losses at Nunaluk

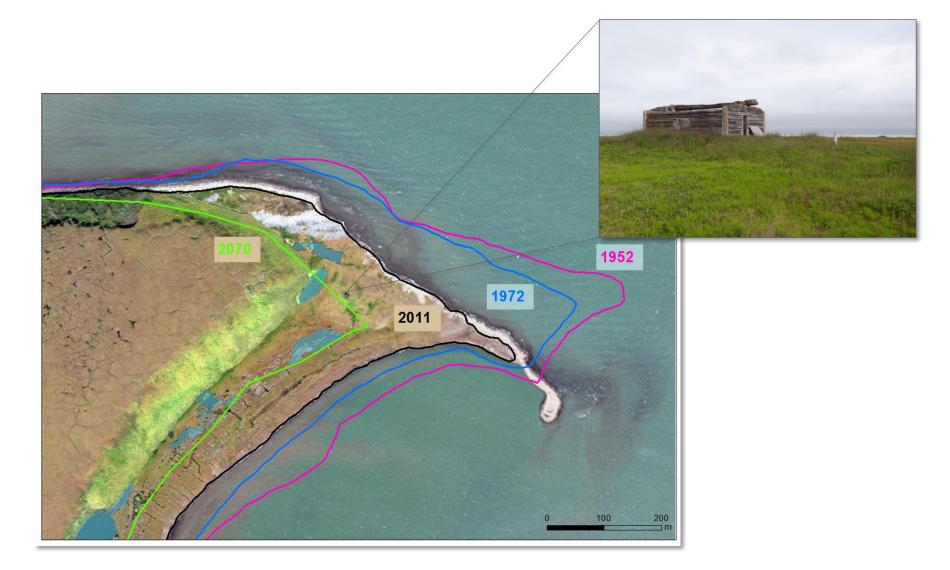






Cultural losses at Niakolik





8/10



C

HELMHOLTZ

Conclusions



- The overall mean erosion within the last 60 years is 1 m/a
- The overall trend goes towards acceleration of coastal erosion
- Arctic coastal cultural sites are extremely threatened by coastal erosion (50 % will be gone by 2070)









